

Appendix H. Flood Planning Level and Hydraulic Category Mapping

List of Figures

- · Figure H-1 and insets (A) and (B) Flood Planning Area
- · Figure H-2 and insets (A) and (B) Flood Hazard and Hydraulic Categories

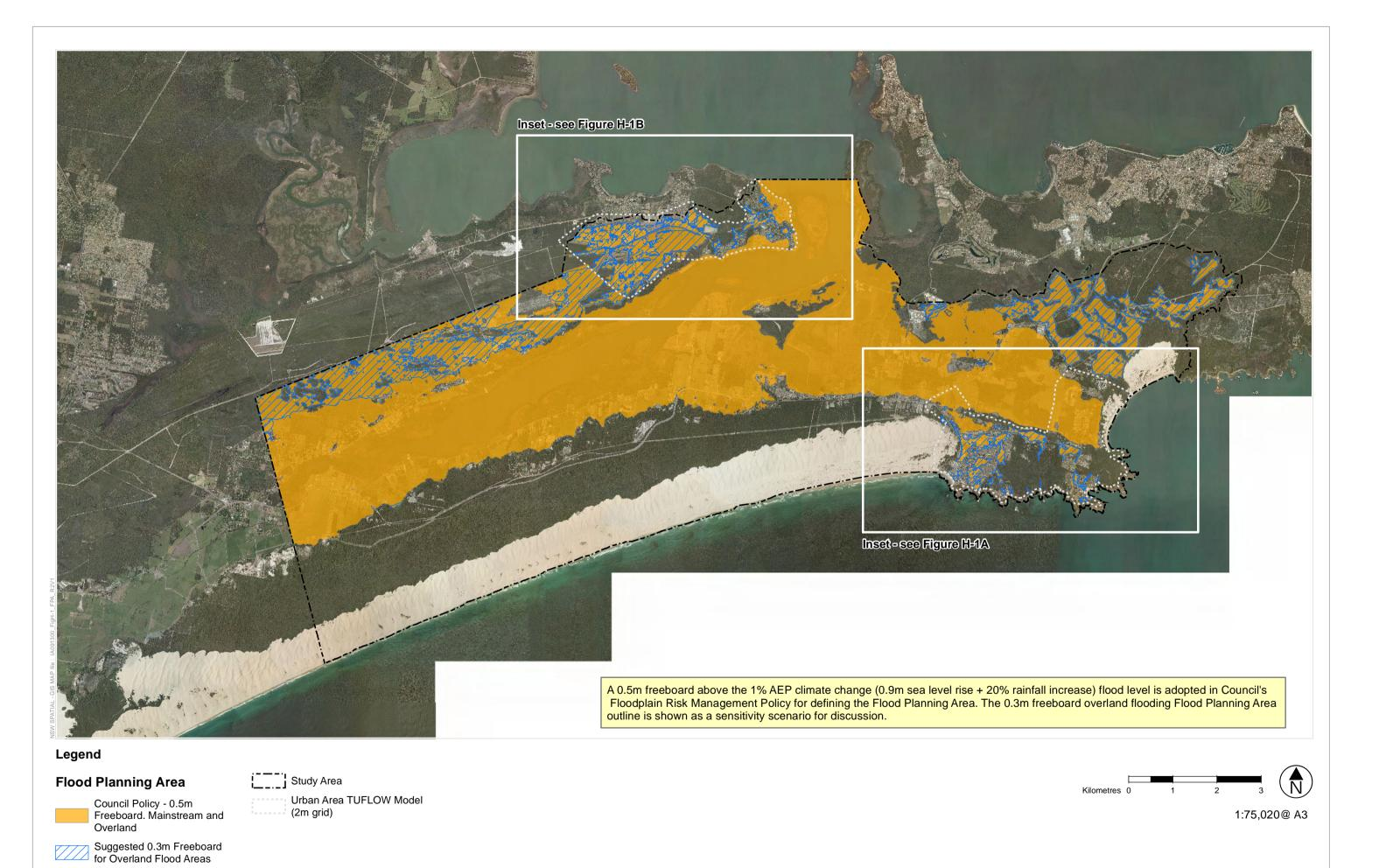
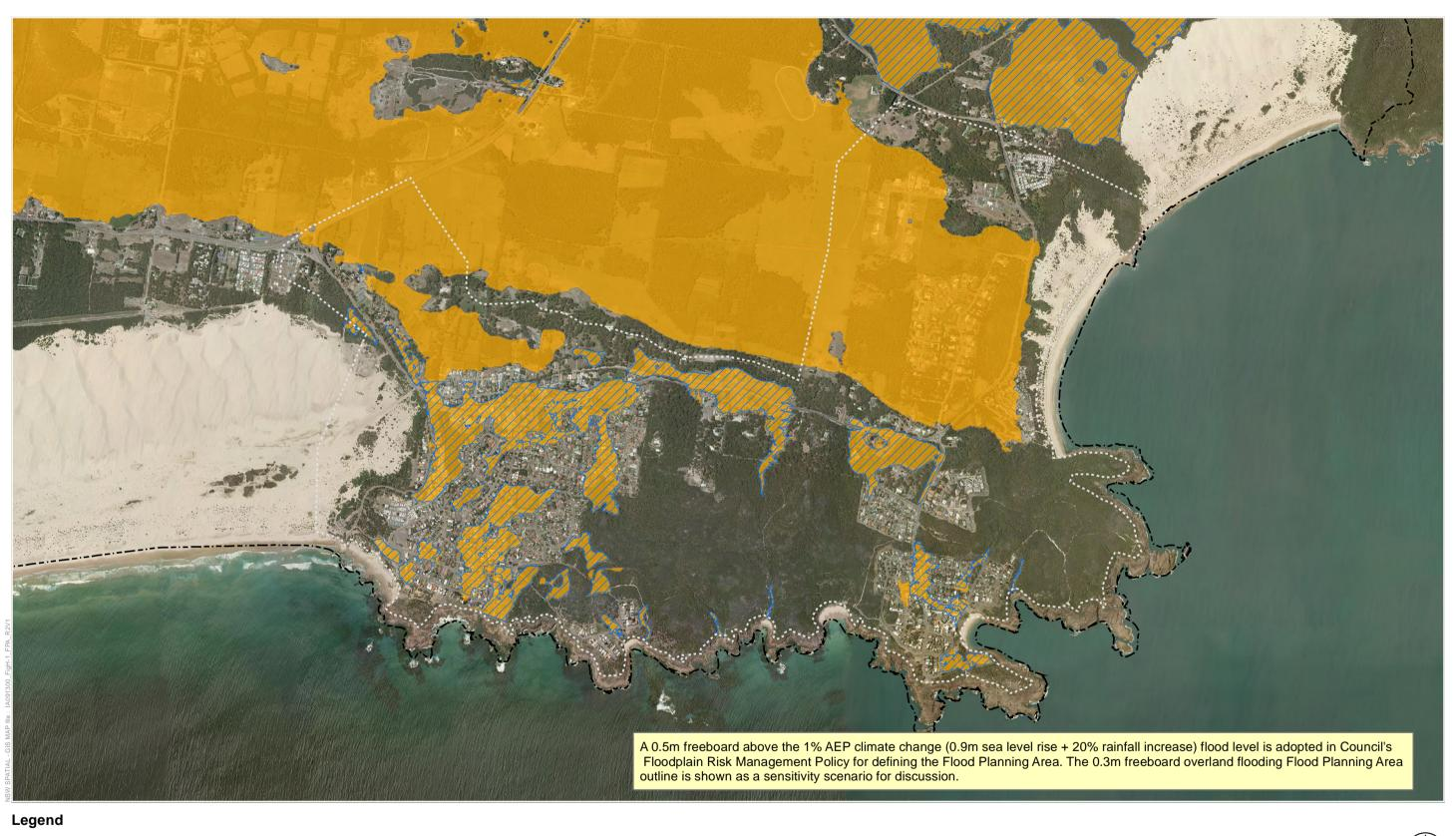



Figure H-1 Provisional Flood Planning Area - Overall Study Area View

JACOBS





Council Policy - 0.5m Freeboard. Mainstream and Overland

Suggested 0.3m Freeboard for Overland Flood Areas

Study Area Urban Area TUFLOW Model (2m grid)

Kilometres 0

1:20,000@ A3



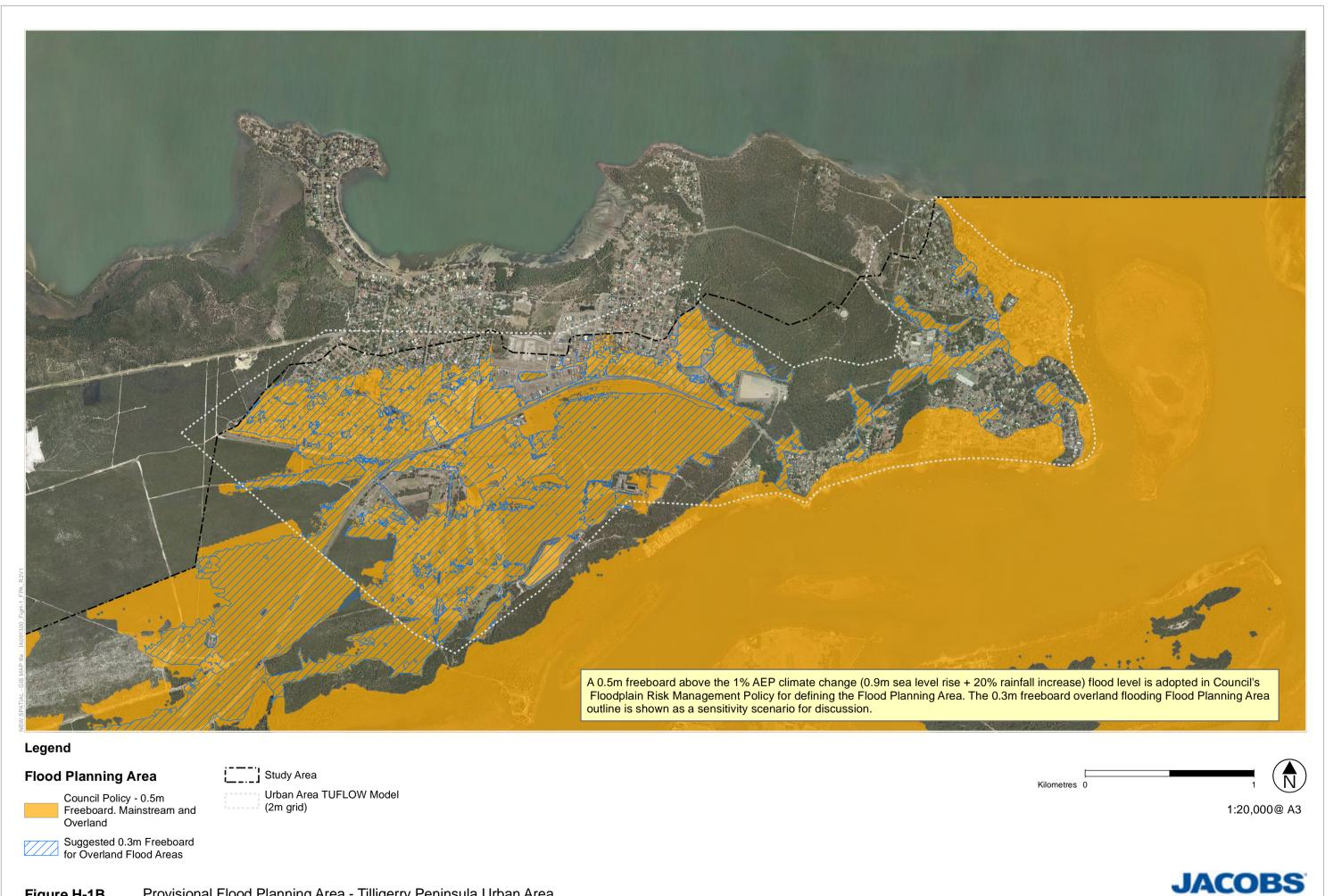


Figure H-1B Provisional Flood Planning Area - Tilligerry Peninsula Urban Area

ANNA BAY AND TILLIGERRY CREEK FLOOD STUDY

