

DISCLAIMER

Port Stephens Council accepts no responsibility for any errors, omissions or inaccuracies whatsoever contained within or arising from this map. Verification of the information shown should be obtained by an appropriately qualified person(s).

© Department Of Lands © Port Stephens Council

This map is not to be reproduced without prior consent.

0 metres 1000

Open Space Management Plans

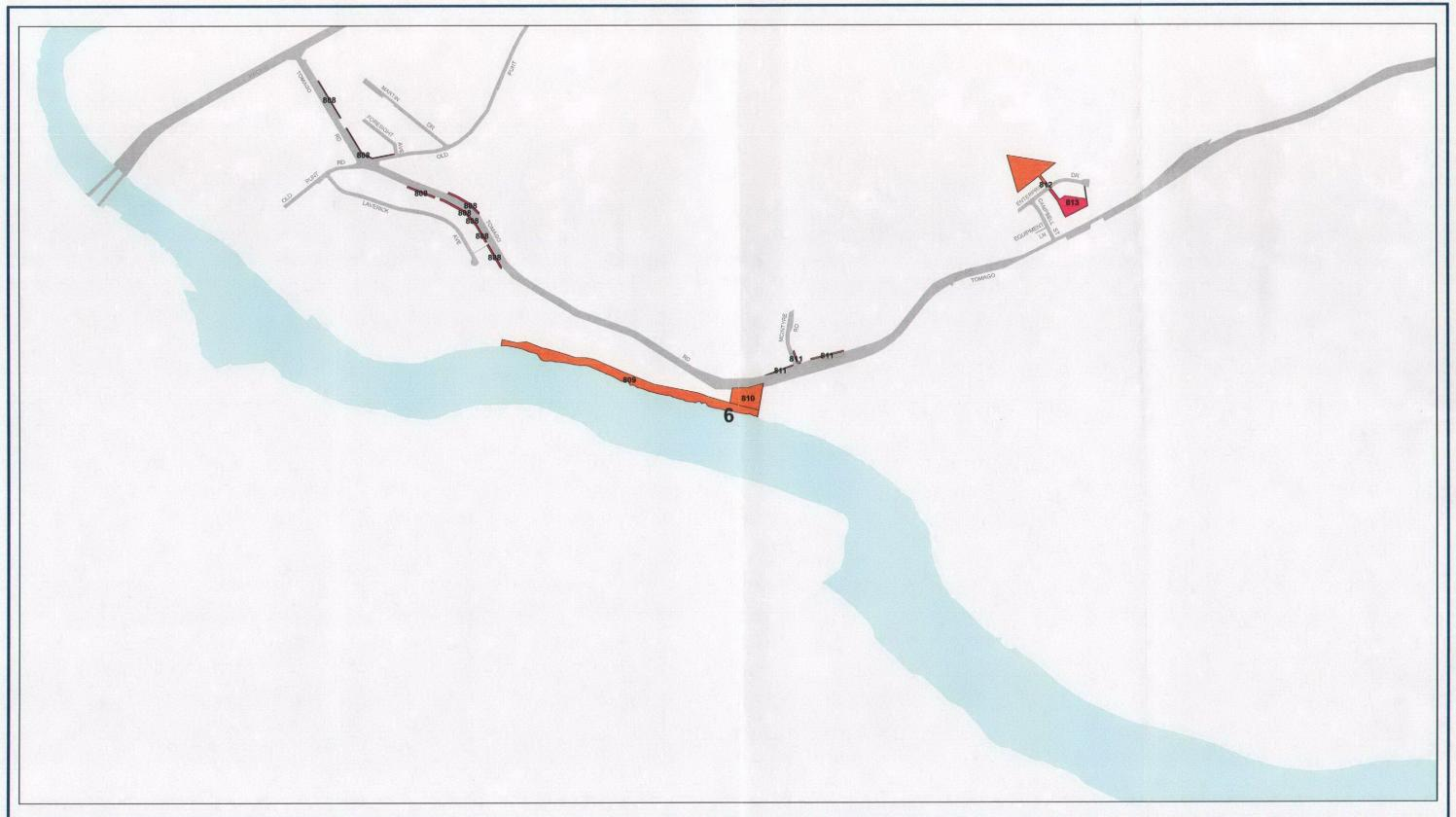
GENERAL COMMUNITY USE


Sheet Number: 14

GENERAL COMMUNITY USE OTHER OPEN SPACE

PRINTED ON: 03.07.03

SHEET LOCALITY





DISCLAIMER

Port Stephens Council accepts no responsibility for any errors, omissions or inaccuracies whatsoever contained within or arising from this map. Verification of the information shown should be obtained by an appropriately qualified person(s).

© Department Of Lands © Port Stephens Council

This map is not to be reproduced without prior consent.

0 metres 1000

Open Space Management Plans

GENERAL COMMUNITY USE

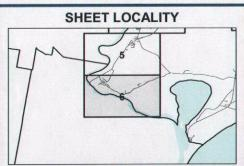
Sheet Number: 6

LEGEND


GENERAL COMMUNITY USE

OTHER OPEN SPACE

SCALE: 1:20000 PRINTED ON: 03.07.03







DISCLAIMER

Port Stephens Council accepts no responsibility for any errors, omissions or inaccuracies whatsoever contained within or arising from this map. Verification of the information shown should be obtained by an appropriately qualified person(s).

© Department Of Lands © Port Stephens Council

This map is not to be reproduced without prior consent.

0 metres 1000

Open Space Management Plans

GENERAL COMMUNITY USE

Sheet Number: 9





116 Adelaide Street, Raymond Terrace NSW 2324. Phone: (02) 49800255 Fax: (02) 49873612 Email: council@portstephens.nsw.gov.au

APPENDIX B – CROWN RESERVE INFORMATION

CROWN RESERVES SUBJECT TO THE PLAN OF MANAGEMENT

Reserve Trusts appointed under the Crown Lands Act 1989 are charged with care, control and management of the reserve of which they are appointed trustee. Port Stephens Council is the appointed Trustee of the following Crown Reserves that are proposed to be subject to this plan of management.

Map Ref Reserve No. Trust Name